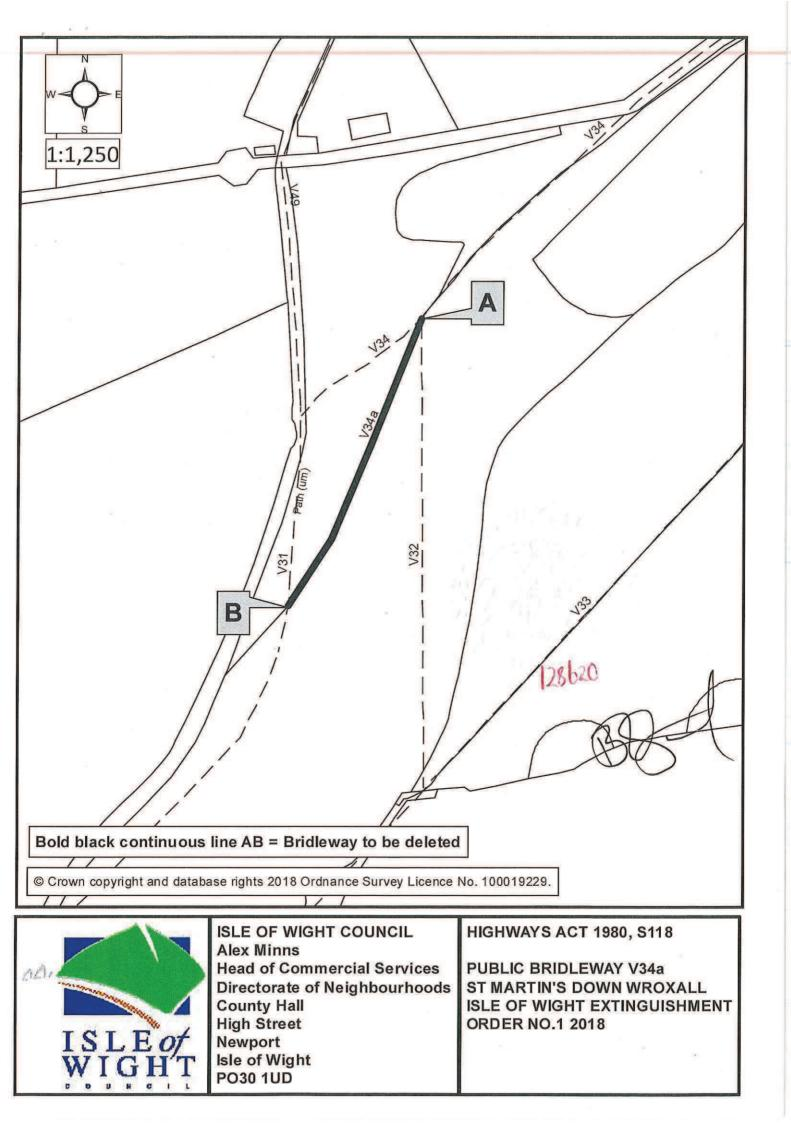


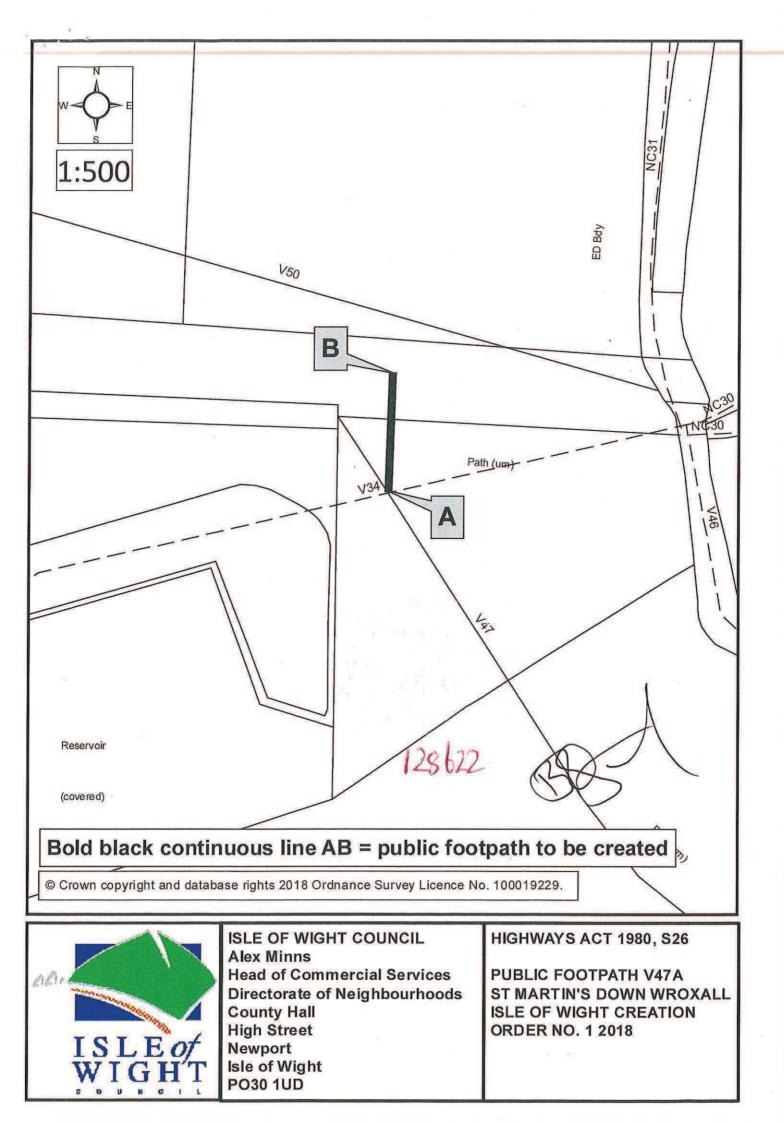
DEFINITIVE MAP MODIFICATION ORDER

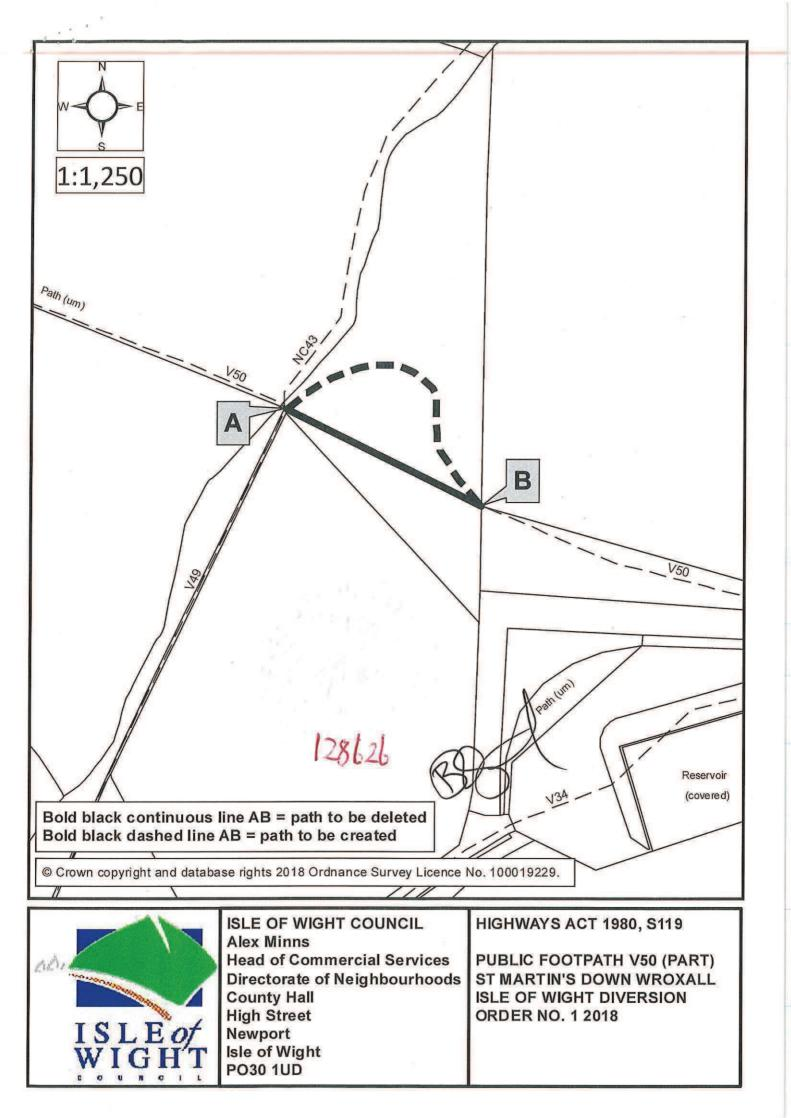
Based upon (or reproduced from) the OS 1/10,000 scale map with the permission of the Controller of HM Stationary Office Crown copyright reserved. Ordnance Survey Licence: No 076694 Path to be added to the Definitive Map:

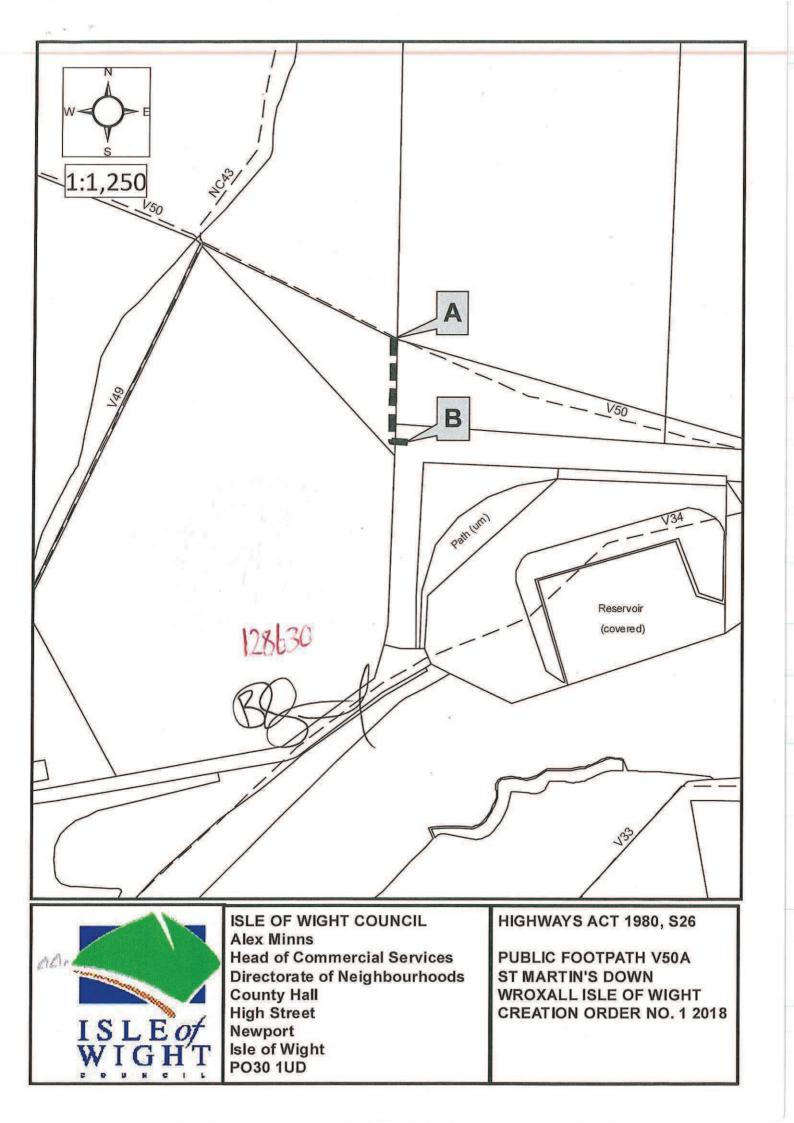
Bridleway A-B Cooks Castle Farm, Wroxall

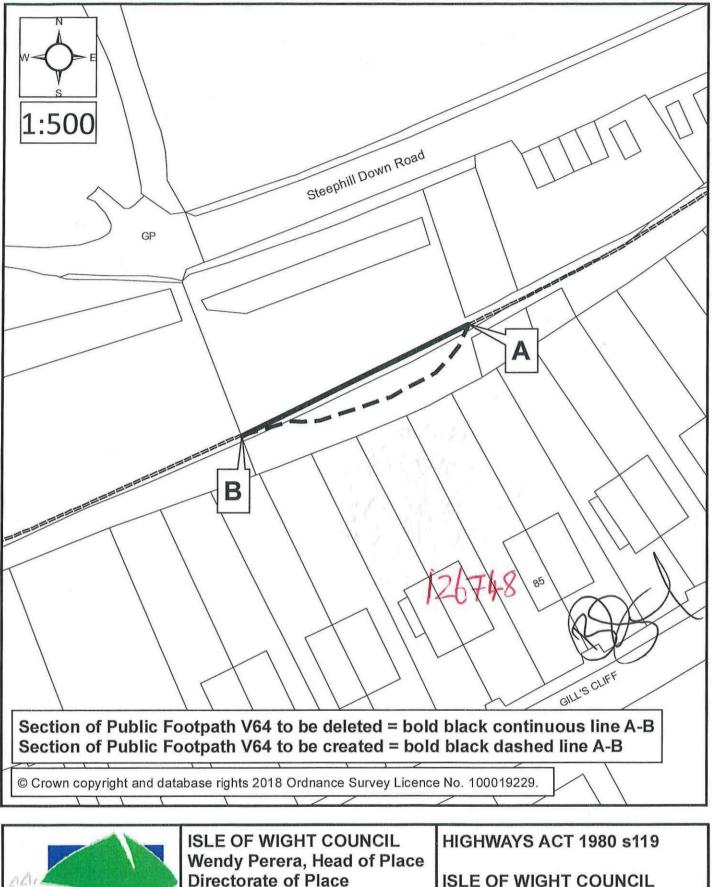
Scale 1/2500











County Hall

High Street

Isle of Wight

PO30 1UD

Newport

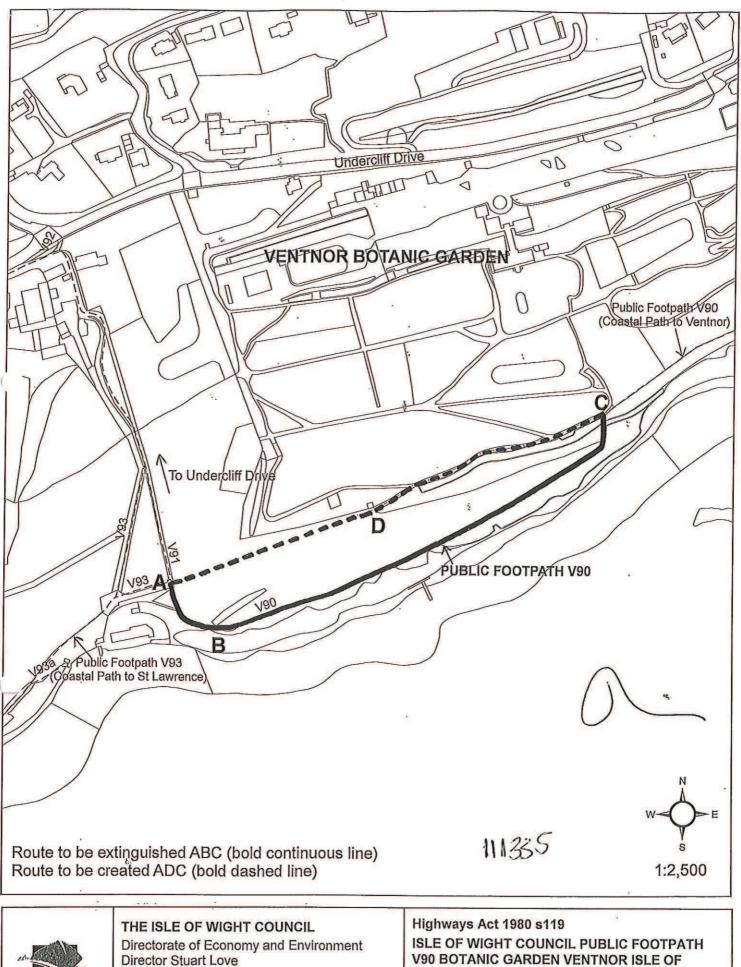
ISLEOF

U

T

5 7 K

ISLE OF WIGHT COUNCIL PUBLIC FOOTPATH V64 (PART) VENTNOR ISLE OF WIGHT DIVERSION ORDER NO. 1 2018



Engineering Services

Newport, Isle of Wight

County Hall

High Street

PO30 1UD


.,

5.

WIGHT DIVERSION ORDER NO. 1 2011

Based upon (or reproduced from) the OS digital mapping with the permission of the Controller of HM Stationary Office Crown copyright reserved.

Ordnance Survey Licence: No 100019229.2008



Engineering Services

Newport, Isle of Wight

County Hall

High Street

PO30 1UD

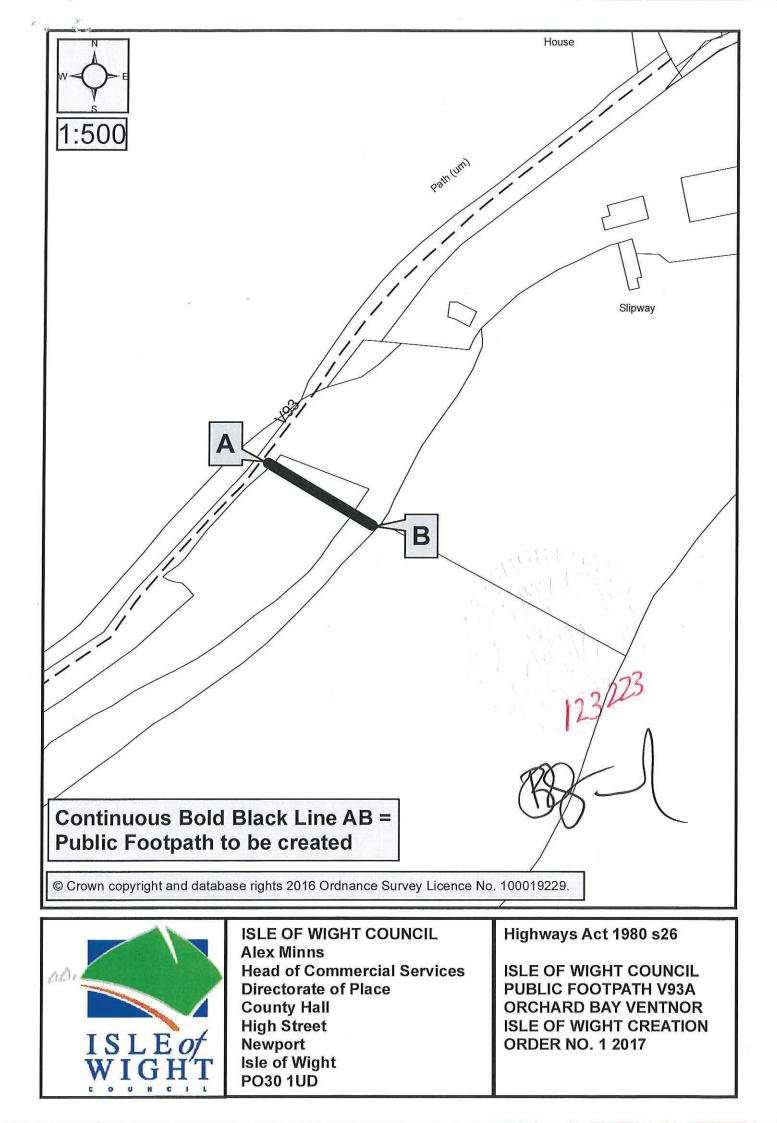
.,

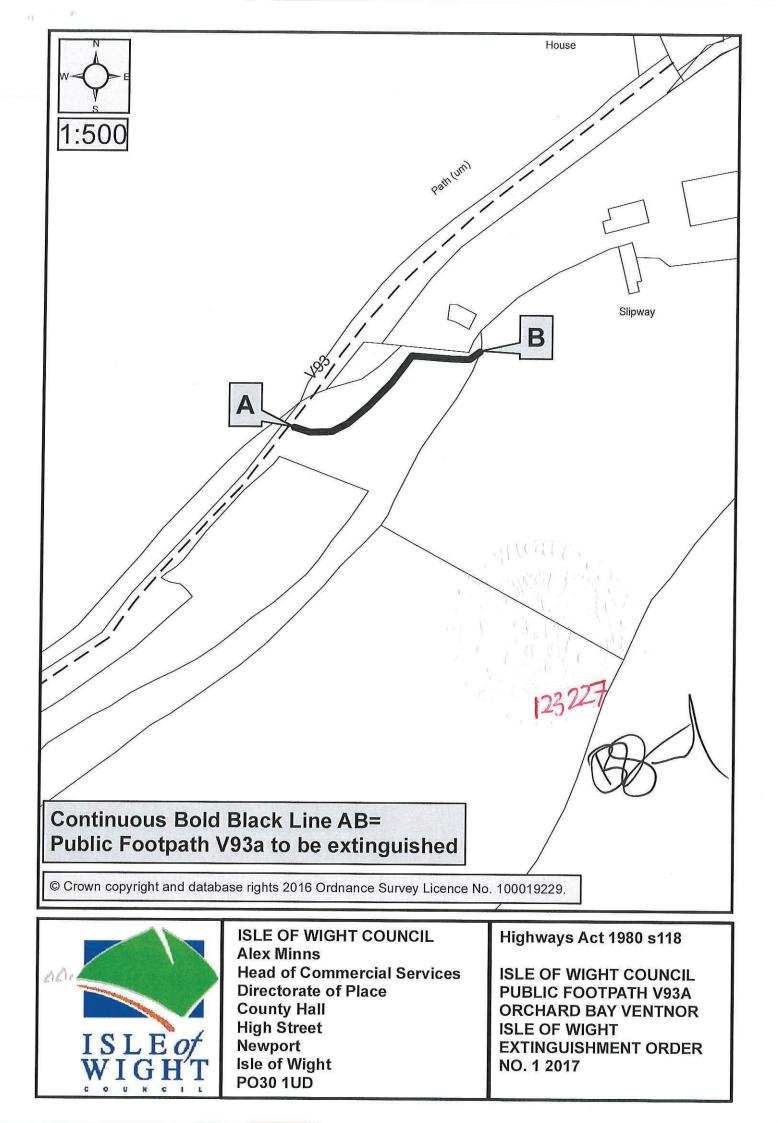
5.

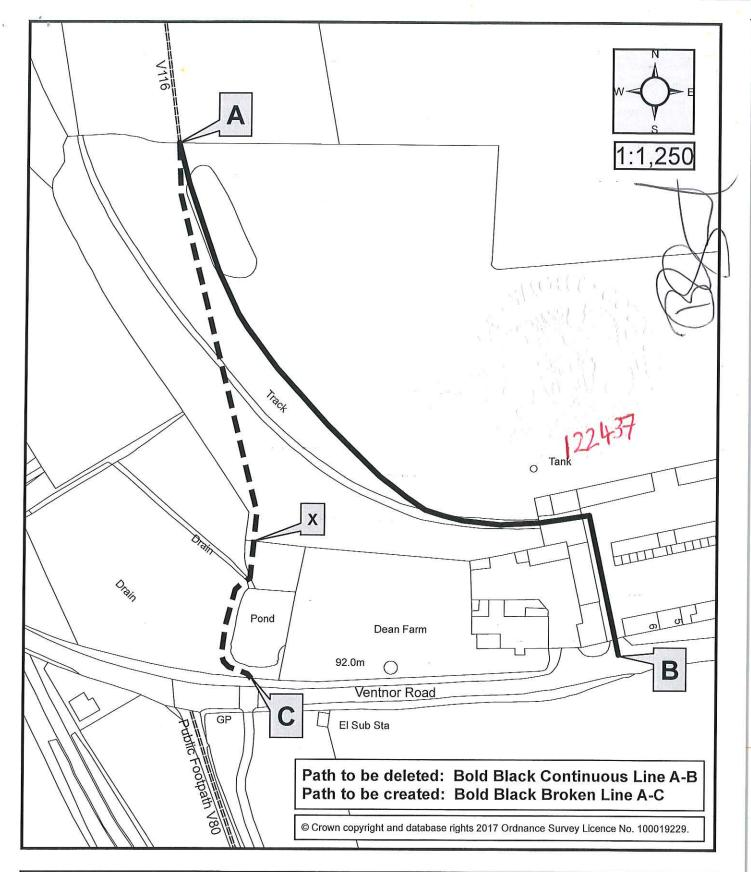
WIGHT DIVERSION ORDER NO. 1 2011

Based upon (or reproduced from) the OS digital mapping with the permission of the Controller of HM Stationary Office Crown copyright reserved.

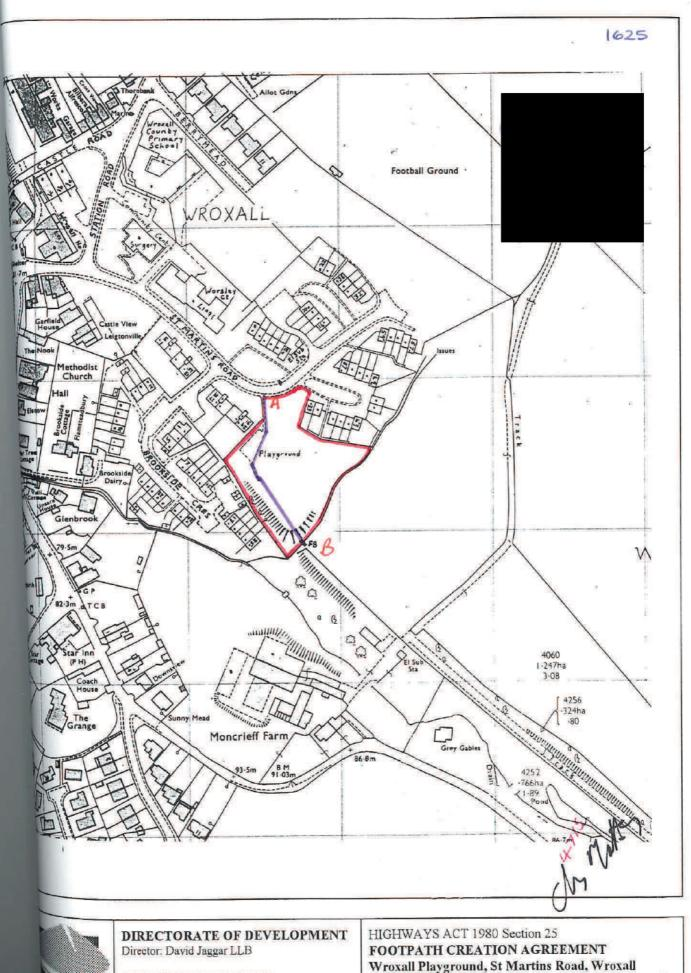
Ordnance Survey Licence: No 100019229.2008







Alex Minns Head of Commercial Services Directorate of Place County Hall High Street Newport ISLE OF WIGHT OL (PART) DEAN FARM WHITWELL VENTNO ISLE OF WIGHT DIVERSION ORDER NO. 1 2017	V116
---	------



COUNTY HALL, NEWPORT ISLE OF WIGHT, PO30 1UD Telephone : (01983) 821000

EO

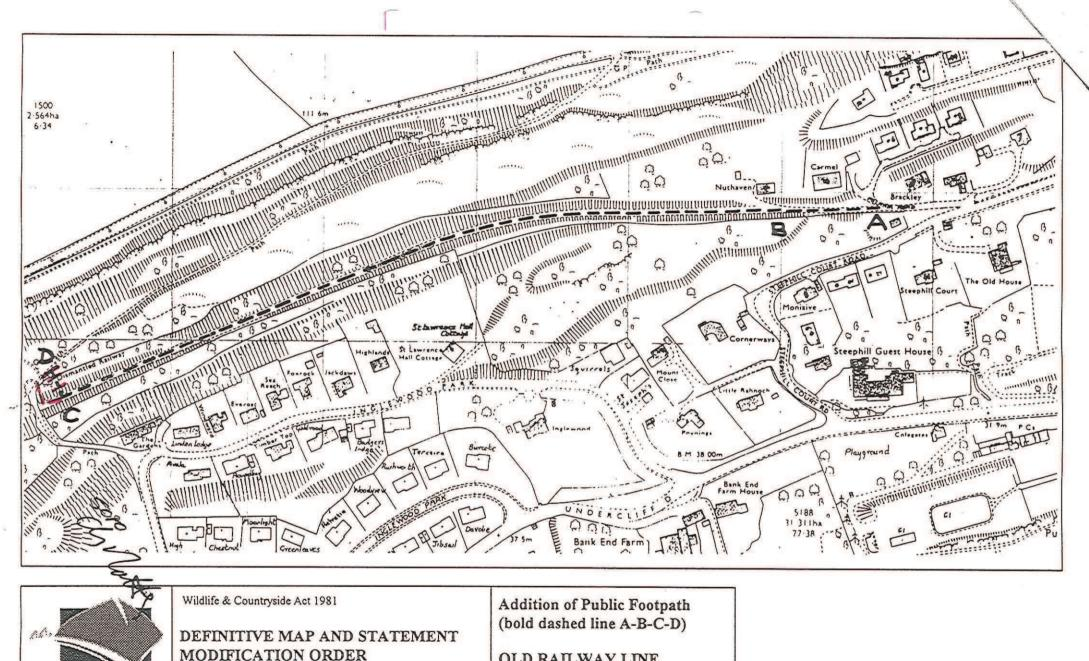
ίΗί

Steve Howell Bsc(Hons) C Eng MICE MIHT Head of Highways and Transportation

South Wight Housing Association / Isle of Wight Council

Scale: 1/2500

Based upon (or reproduced from) the OS 1 2500 map with the permission of the Controller of HM Stationary Office Crown copyright reserved. Ordnance Survey Licence: No 076094



OLD RAILWAY LINE St Lawrence, Ventnor

Scale 1/2500

Based upon (or reproduced from) the OS 1/2500 scale map

with the permission of the Controller of HM Stationary Office Crown copyright reserved. Ordnance Survey Licence: No 076694

E

