
Town and Village



A man is rowing a boat with a woman passenger on Lukeley Brook, Newport. Circa. 1890-1914 IWCMS.1995.563




Barges at Newport Quay. Coal barges moored on the River Medina at Newport Quay. Circa. 1890-1914 IWCMS.1996.41




Newport Quay. A barge waits at a warehouse by the railway bridge at the meeting of the Lukeley Brook and the River Medina.

Circa. 1890-1914

WCMS.1996.48



What will she fetch? A horse is being sold in St James Square, Newport, on Market day. St James Square was the site of Newport Animal Market between 1532 and 1927. Circa. 1900 IWCMS.1995.562



A stream in Castle Street, Carisbrooke.

Circa. 1890-1914 IWCMS.2012.487




The Royal Marine Hotel and Pavilion Private Hotel at Cowes Parade. Circa. 1901-1910



Ryde - Union Street. A view of Union Street, Ryde. On the extreme left is the cart of porter C. Brown, licenced no.4, luggage conveyed to any part of town. Circa. 1900-1910



Ryde - On the Strand. A view of Ryde looking toward the Royal Pier Hotel. The Albany Hotel is on the left. Horse drawn vehicles can be seen in the foreground. Circa. 1890-1914 IWCMS.1995.568



Brading - Town Hall. A view of Brading Old Town Hall and Church.

A boy is standing in the middle of the High Street.

Circa. 1890-1914




Brading - The Stocks. The stocks at Brading Old Town Hall.

Circa. 1890-1914

WCMS.2012.549



A view of the river and Mill House at Alverstone. Rowing boats are moored on the river and a cart can be seen on the track in the background. Circa. 1890-1914



Godshill. Isle of Wight. A view down the High Street, Godshill looking towards the Church. Circa. 1890-1914 IWCMS.2012.740




Godshill Church and surrounding cottages. Circa. 1890-1914

IWCMS.1995.580




A queue of people outside the premises of F.H. Masters, Baker and Pastry Cook on Sandown High Street. F.H. Masters does not appear in the 1898 Kelly's Directory, but is listed in the 1911 Kelly's Directory at 16 High Street. Circa. 1899-1914



High Street, Shanklin. A view looking up the High Street, Shanklin.

Circa. 1890-1914

WCMS.2012.720



Shanklin. A view looking down the High Street, Shanklin.
Circa. 1890-1914



A view of Shanklin Old Village. A Mew Langton (Newport brewery) wagon can be seen making a delivery in the background.

Circa. 1890-1914



Shanklin Old Village. A view of Shanklin old village, the Crab Hotel can be seen in the background. 1898 IWCMS.1995.556




A view of the Buddle Inn at Niton. A group of people are seated on the grass to the right of the Inn. Circa. 1890-1914 IWCMS.2012.399



Shalfleet - Cottage. A thatched cottage in the village of Shalfleet.

Circa. 1890-1914

IWCMS.2012.378



A view showing houses on the road by Bonchurch Pond.

Circa. 1890-1914

WCMS.2012.20



Yarmouth - From the Bridge. A view from the Yar Bridge, showing Yarmouth Castle and pier. Circa. 1890-1914 IWCMS.1995.566