



# THE ISLE OF WIGHT COUNCIL Directorate of Environment and Neighbourhoods Director Stuart Love

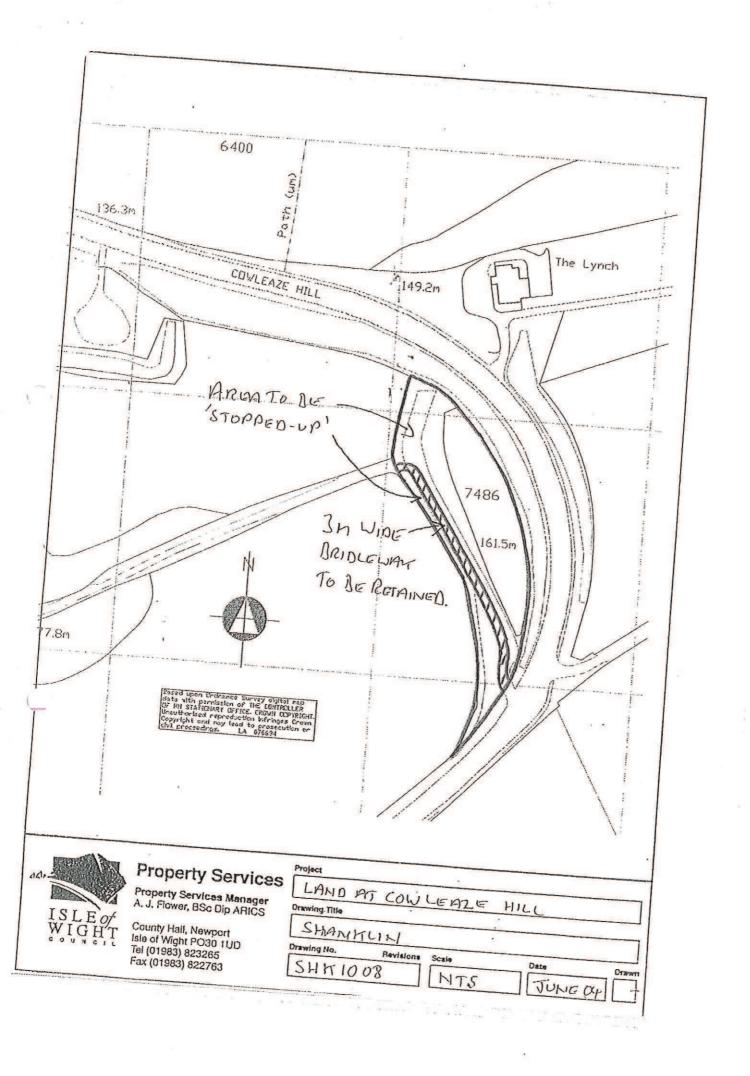
**Engineering Services** 

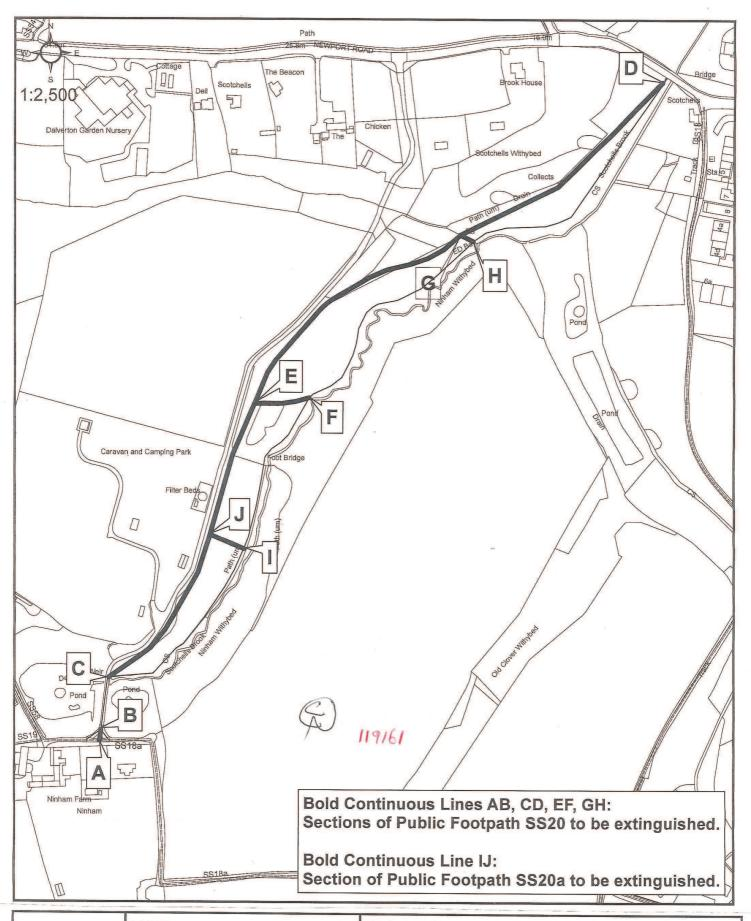
Enterprise House, St Cross Business Park Newport IW, PO30 5WB Highways Act 1980 s119

Scale 1/1250

ISLE OF WIGHT COUNCIL PUBLIC FOOTPATH SS7 CORNER COTTAGE, LUCCOMBE, ISLE OF WIGHT DIVERSION ORDER No. 2 2008

Based upon (or reproduced from ) the OS digital mapping with the permission of the Controller of HM Stationary Office Crown copyright reserved. Ordnance Survey Licence: No 100019229.2008







## ISLE OF WIGHT COUNCIL

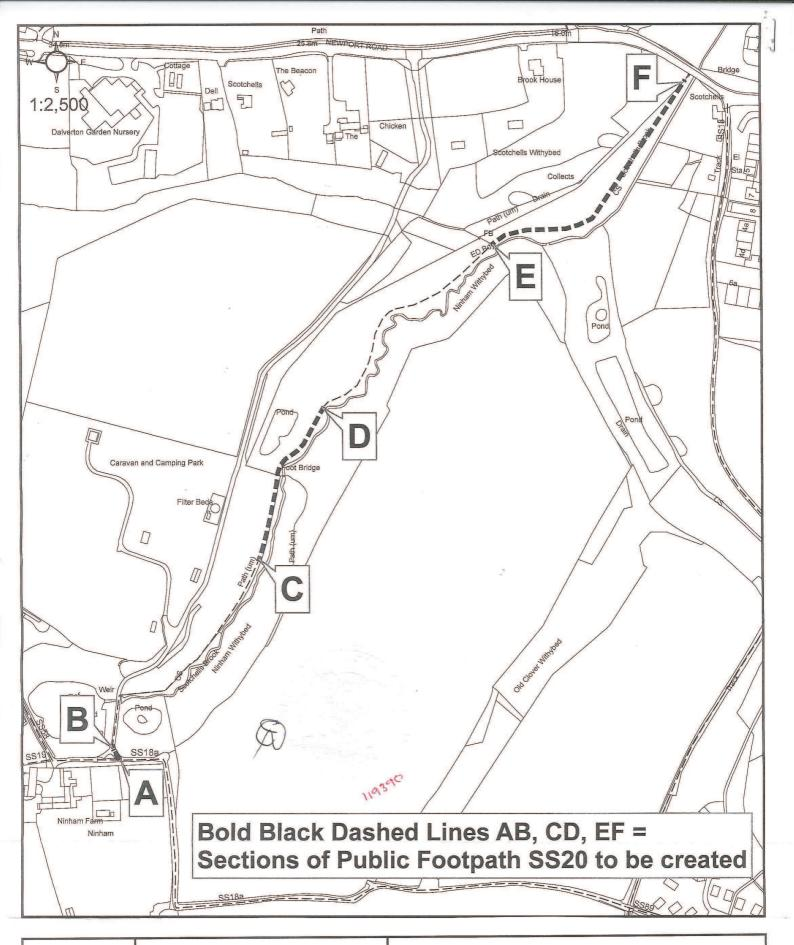
Alex Minns, Head of Commercial Services Economy, Tourism & Leisure County Hall High Street

Newport Isle of Wight PO30 1UD

## Highways Act 1980 s118

ISLE OF WIGHT COUNCIL PUBLIC FOOTPATHS SS20 AND SS20a (PARTS) SCOTCHELLS BROOK NINHAM SHANKLIN ISLE OF WIGHT EXTINGUISHMENT ORDER NO. 1 2015

Based upon (or reproduced from ) the OS digital mapping with the permission of the Controller of HM Stationary Office Crown copyright reserved. Ordnance Survey Licence: No 100019229. 2015





ISLE OF WIGHT COUNCIL

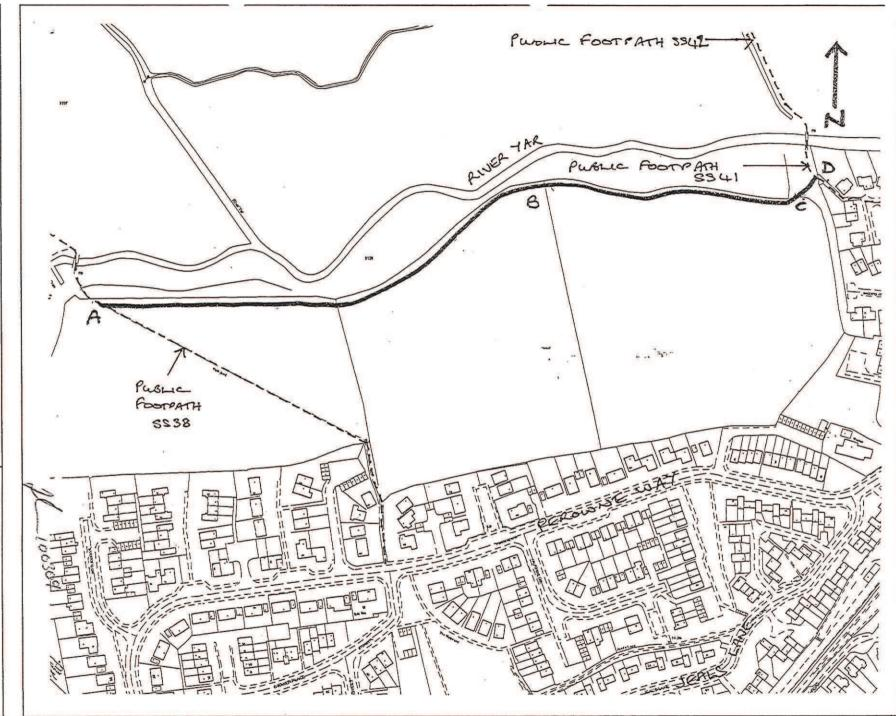
Alex Minns, Head of Commercial Services Economy, Tourism & Leisure County Hall High Street

Newport Isle of Wight PO30 1UD

Highways Act 1980 s26

ISLE OF WIGHT COUNCIL PUBLIC FOOTPATH SS20 SCOTCHELLS BROOK NINHAM SHANKLIN ISLE OF WIGHT CREATION ORDER NO. 2 2015

Based upon (or reproduced from) the OS digital mapping with the permission of the Controller of HM Stationary Office Crown copyright reserved. Ordnance Survey Licence: No 100019229. 2015





Wildlife & Countryside Act 1981

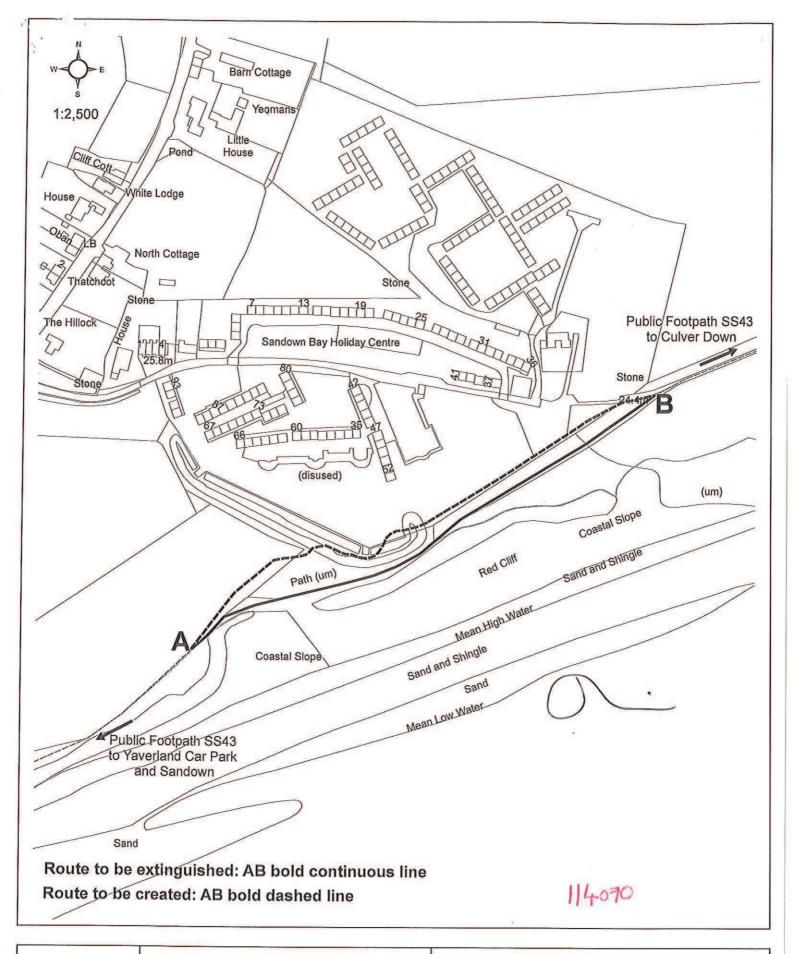
# DEFINITIVE MAP & STATEMENT MODIFICATION ORDER

Based upon (or reproduced from) the OS 1/2500 scale map with the permission of the Controller of HM Stationary Office Crown copyright reserved. Ordnance Survey Licence: No 076694

Path to be added to the Definitive Map:

Public Footpath A-B-C-D Mortonbrook, Sandown

Scale 1/2500





## THE ISLE OF WIGHT COUNCIL

Directorate of Environment & Neighbourhoods
Director Stuart Love
Engineering Services
County Hall
High Street, Newport
Isle of Wight, PO30 1UD

### Highways Act 1980 s119

ISLE OF WIGHT COUNCIL PUBLIC FOOTPATH \$\$43 RED CLIFF YAVERLAND SANDOWN ISLE OF WIGHT DIVERSION ORDER No. 1 2013

Based upon (or reproduced from) the OS digital mapping with the permission of the Controller of HM Stationary Office Crown copyright reserved. Ordnance Survey Licence: No 100019229.

