
## Working towards 2026: Restoring Lost Routes

or

Experiences of submitting 50 DMMO applications in 12 months

Phil Wadey, BHS Historic Research Advisor






Fulfilling your passion for horses

### Highway Hunting

- Another term for finding **unrecorded public rights of way**, and applying for them to be added to
  - The definitive map of rights of way, and/or
  - The List of Streets Maintainable at the Public Expense





EC202 Oakridge Lane, Aldenham

#### EC349 Hyde Lane, St Stephen




EC328 Hogg Lane, Aldenham

EC793 Coltsfoot Lane, Anstey



- This route would not be recordable
- So it wouldn't appear on maps
- So over time, it could disappear from use






Fulfilling your passion for horses



- This route would have ceased to exist in law
- Landowner could use land for other purposes
- What is the alternative route?
- (It's the A5)








- This route would become a footpath.
- Motor vehicle use would be illegal
- Access to BW next to the red car no longer a right on horseback
- Effective loss of the BW



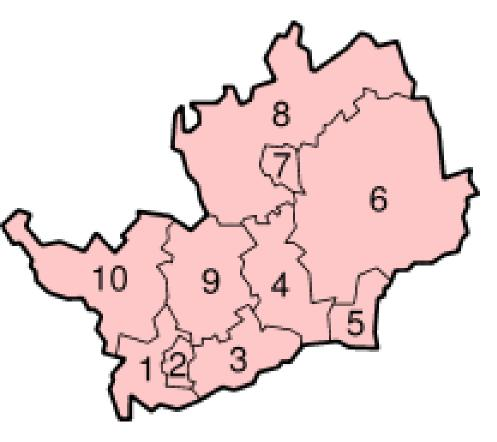


- Public rights would cease to exist
- It would leave two cul-desac paths with no way of linking them
- Effective loss of a BW





#### Hertfordshire

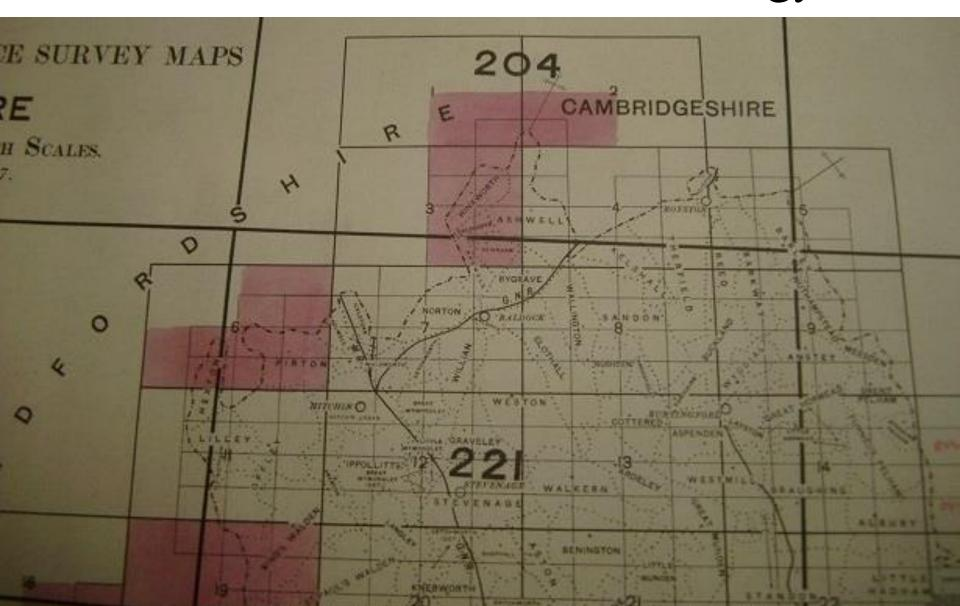




- 634 square miles
- 10 districts
- 135 parishes

 How many unrecorded ways?

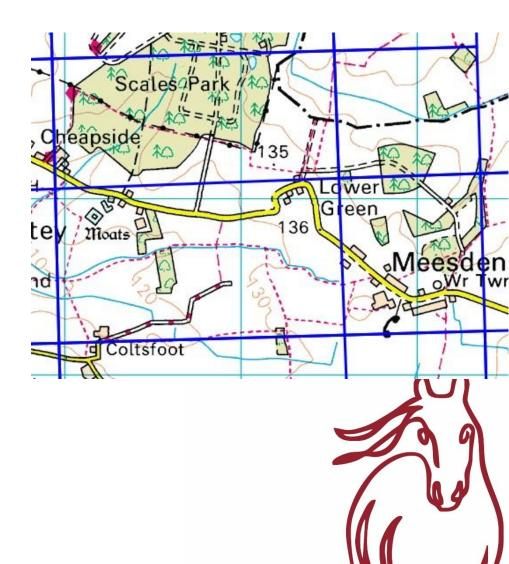
#### Hertfordshire Methodology



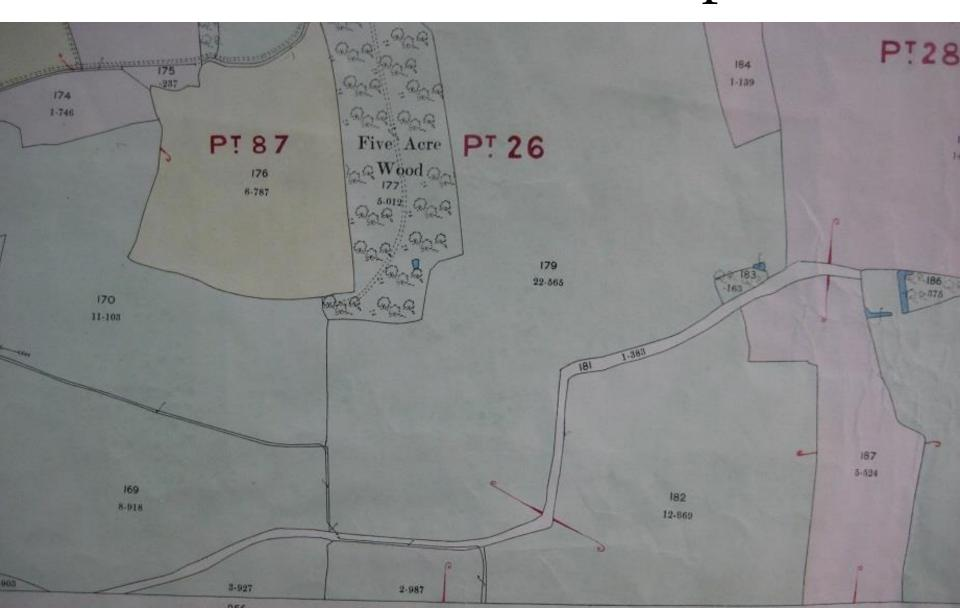
#### Hertfordshire Methodology

- 528 small grid squares
- One at a time
- Start with Inland Revenue Valuation Maps (c.1910)





#### Inland Revenue Maps



#### Lists!


34 And			
Hertfordshire IX 8			Out of county
Hertfordshire IX 9	IR 126/4/79	IR1/	No unrecorded white roads found.
Hertfordshire IX 10	IR 126/4/80		Part of Anstey 10 FP is shown as a white road. All the route is named as "Roger's Lane". The first part of Anstey 11 FP is shown as a white road. need to see Herts IX 14 to see if it continues as such. No other unrecorded white roads found.
Hertfordshire IX 11	IR 126/4/81		EC791 Brent Pelham and Meesden 10 BW is shown as a white road and named "Wood Lane". EC792 Brent Pelham and Meesden 1 BW is shown as a white road. EC793 Brent Pelham and Meesden ORPA is shown as a white road.
Hertfordshire IX 12	IR 126/4/82	IR1/	No unrecorded white roads found.

# But this is just an indexing method – we still have to check other sources

EC		Hertfordshire Definitive Map Work	OS Map	OS Area Book	Dury & Andrews	Bryant	Tithe	Inclosure	Railway	Object Name Bk	OS Boundary	IR 1910	MAF	HCC N Roa
No	HCC	Brief Description												
<u>641</u>	EH410	Thundridge and Ware Rural UUCR1 Poles Lane	H 29-4	Thundridge 116		Dr Rd	Not Ckd	Not Ckd	N/A	OS35/3317		IR126/4/222	MAF73/18/29	Not Sł
641	1	-do-	H 29-8	Ware 232		Dr Rd	Not Ckd	Not Ckd	N/A	OS35/3317		IR126/4/226		1010000
	DAC130	Tring Rural UUCR 1	H 25-2	Tring 246			Not Ckd	Not Ckd	N/A	Not named	N/A	IR126/8/31	73/18/25	Not SI
<u>643</u>	DAC131	Tring Rural UUCR 2 Puttenham / joins Bucks route	H24-8&25-5	Puttenham 68			Not Ckd	Not Ckd	N/A	Not named		IR126/8/29&32	73/18/24&25	Not Sł
644	2	Tring Rural UUCR 3 Puttenham N	H 25-1	Puttenham 18		L or B						IR 126/8/30	73/18/25	Not Sł
645		Walkern UUCR 1												Not Sł
646		Little Berkhamstead 14 FP upgrade	H 36-10	LB - No LU		L or B						IR126/4/270	73/18/36	Not SI
647		Potters Bar/Enfield boundary path									-			
648		Northaw 13 FP to Holly Hill and extension to The Ridgeway	M 2-9	Enfield 78									73/27/2	Mid
649		Northaw Parallel to Coopers Lane Road												
650		Clothall 19 FP to RB + RB, Harveyshill Farm												
<u>651</u>		Cottered 12 BW to RB Spring Lane	H 13-3/7	Cottered 297		L or B	Not Ckd	Not Ckd	N/A	OS35/3264	N/A	IR126/4/121 part 1	73/18/13	Pt is
652		Weston 36 BW to RB Lolleywood Lane												
653		Weston Dane End Farm route 5U18												
<u>654</u>		Rickmansworth 32 FP upgrade or add width												
<u>655</u>	EH	Walkern 42 FP upgrade and extend												




Fulfilling your passion for horses



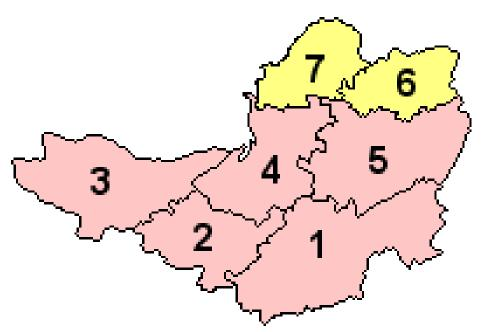
#### Hertfordshire Results

- Inland Revenue records photographed for approximately 95% of the county (50% during the project)
- Checked against definitive map
- 151 routes for investigation (now over 200)
- 51 applications made (restricted byway)
- Total cost: £3,706 (£73 per application)





#### Somerset



- 1,610 square miles
- 7 districts
- 417 parishes


 How many unrecorded ways?



## Somerset approach: route led

- Create long list of paths based on inputs from Affiliated Bridleways Groups
- 2. For identified paths, do 'initial research' for those parishes/map sets
- 3. If positive, then collect supporting evidence from Somerset Heritage Centre
- 4. View route on the ground
- 5. Make applications






#### The long list

• All of these were suggested by people with local knowledge (we only looked at part of Somerset)

- 87 possible routes initially, and at least another 12 came to our attention
- 49 parishes
- 4 affiliated bridleway associations plus a few individuals






#### Somerset Results

- 56 DMMO applications submitted
  - 20 were for upgrades and 36 were for additions
- Total length 36 miles (57.6 km)
- About 22.5 miles (36km) currently ridden
  - Longer than the Channel Tunnel
- Riders will feel the effect of closure of 22.5 miles of paths currently in use





#### Somerset Method Notes

- A lot of riders do not know the status of the routes they currently ride, nor do they realise that they could loose them in 2026.
- Local knowledge is very valuable, local people often know where the unrecorded routes are.
- Many DMMO applications are for routes already in use
  - Land use is unaffected
  - Path saved from extinguishment on 1 January 2026
  - Clarity brought in by examination of the evidence.





#### Conclusions

- Plenty of unrecorded routes to be found
- There are many other sources that we need to be checking to find candidate routes
- Building a research library is essential
- More volunteers are needed!

• Failure to take action is throwing away riding routes!



#### Way Forward (1)

- Regardless of approach, you need to get the evidence
- Systematic research means no paths are missed
- But this costs TIME and EXPENSES

TIME

- Be thorough & systematic
- Store logically
- Pool data with others



#### EXPENSES


- Plan ahead
- Share workload with others



#### Way Forward (2)

- We need to ensure the review of un- or under recorded paths is done once, properly
- We need more volunteers
- We need to be lobbying for classes of exemption from the cut off date provisions





#### Any Questions?



Fulfilling your passion for horses

